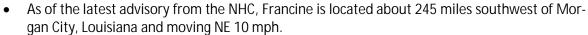


Tropical Activity Hurricane Francine - CAT 1

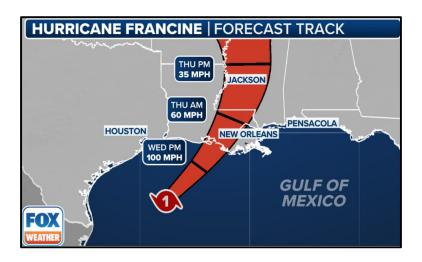
- As Hurricane Francine barrels towards Louisiana's coastline, a life-threatening storm surge and hurricane-force winds are expected to impact the state.
- Multiple parishes in Louisiana have issued mandatory evacuation orders as the Category 1 hurricane is set to make landfall Wednesday afternoon.
- State and local officials are urging residents to prepare for the storm's wrath, which is also expected to bring wide
 - spread power outages, significant flooding and substantial property damage.



- Maximum sustained winds are near 90 mph with higher gusts.
- Francine is expected to strengthen further into a Category 2 hurricane before or at landfall.
- President Joe Biden has already approved an emergency declaration for the Bayou State.
- Mississippi Governor Tate Reeves declared a state of emergency yesterday.
- As much as 10 inches of rain, damaging hurricane-force winds and life-threatening storm surge
 up to 10 feet at the coast.
- Mandatory evacuations are in place for 4 parishes (Plaquemines, Terrebonne, Lafourche, and Jefferson).
- Voluntary evacuations are in place for 7 parishes (Lafayette, Calcasieu, Lafourche, Iberia, St. Mary, Plaquemines, and Cameron).
- The parishes of Jefferson, Plaquemines, Lafourche, Tangipahoa and Terrebonne opened temporary shelters on Tuesday evening.
- St. John the Baptist Parish, St. Charles, St. James and Washington parishes opened shelters on Wednesday morning, advising residents to bring their own food, water and medicine.

Atlantic - Disturbance 1

- Showers and thunderstorms are showing signs of organization with a tropical wave located a few hundred miles to the west-southwest of the Cabo Verde Islands.
- Environmental conditions appear favorable for additional development of this system, and a tropical depression is likely to form over the next few days as the system moves west northwestward at 10 to 15 mph into the central Tropical Atlantic.
- Formation chance through 48 hours...medium...50 percent.
- Formation chance through 7 days...high...90 percent.





Atlantic - Disturbance 2

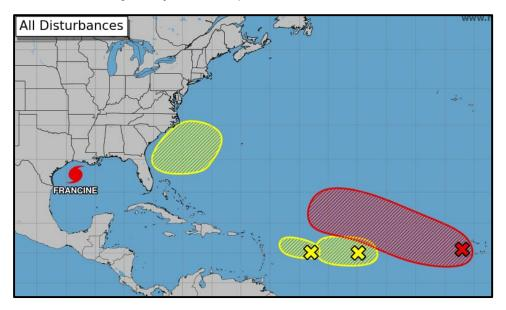
- An elongated area of low pressure located over the central tropical Atlantic continues to produce some disorganized shower and thunderstorm activity.
- Environmental conditions appear marginally conducive for some slight development during the next day or two while the system moves westward at 5 to 10 mph over the central tropical Atlantic.
- Formation chance through 48 hours...low...30 percent.
- Formation chance through 7 days...low...30 percent.

Atlantic - Disturbance 3

- A small but well-defined area of low pressure located several hundred miles to the east of the Leeward Islands is producing an area of disorganized showers and thunderstorms.
- The proximity of dry air near the system is expected to limit additional development over the next couple of days before environmental conditions become even less conducive by this weekend as it moves slowly west northwestward.
- Formation chance through 48 hours...low...10 percent.
- Formation chance through 7 days...low...10 percent.

Atlantic - Disturbance 4

- In a few days, a non-tropical area of low pressure could form along a residual frontal boundary a few hundred miles off the southeastern U.S. coastline.
- Thereafter, some subtropical or tropical development is possible during the early part of next week as the system meanders over the Gulf Stream or drifts slowly northward.
- Formation chance through 48 hours...low...near 0 percent.
- Formation chance through 7 days...low...20 percent.





Joint Preliminary Damage Assessments					
	Event	Number of Counties for IA			
State		Requested	Completed	Start-End	
CA	Park Fire and Borel Fire Jul 24 and continuing	3	2	8/28 - TBD	
NY	Major Flooding (Severe Weather) Aug 19	1	0	9/4 - TBD	

Pending Individual Assistance Declaration Request					
State	Event	Date Submitted	Approved/Denied/ Pending	Number of Counties/Tribes	
PA*	Tropical Cyclone Debby Aug 9-10	8/23/2024	Pending	4 Counties	
IL*	Severe Storms, Tornadoes, Straight-Line Winds & Flooding Jul 13-16	8/28/2024	Pending	7 Counties	
VT*	Severe Storms, Flooding, Landslides & Mudslides Jul 29-31	8/28/2024	Pending	3 Counties	

^{*}Award of task order to contractor pending

WSP USA Inspection Services Active Disasters				
Disaster Number and State	Disaster Type	Number of Counties Declared	Days Since Launch	Registration Deadline
4757 MI	Flooding	9 Counties	211	5/8/2024
4781 TX	Severe Storms & Flooding	40 Counties	114	8/15/2024
4790 MS	Severe Storms, Straight-Line Winds, Tornadoes, and Flooding	6 Counties	91	8/09/2024
4798 TX	Hurricane Beryl	22 Counties	59	10/10/2024
4804 KY	Severe Storms, Straight-Line Winds, Tornadoes, Landslides/ Mudslides	15 Counties	48	9/23/2024
4806 FL	Hurricane Debby	13 Counties	29	10/09/2024



WSP USA Inspection Services Active Disasters				
Disaster Number and State	Disaster Type	Number of Counties Declared	Days Since Launch	Registration Deadline
4807 SD	Flooding	4 Counties	23	10/15/2024

WSP USA INSPECTION SERVICES ACTIVITY

